



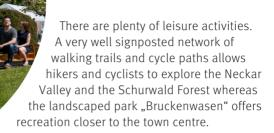




# Welcome to Plochingen

Located in the Neckar Valley at the junction of the Rivers Fils and Neckar and at the foot of the Schurwald Forest, Plochingen is the eastern gateway to the region of Stuttgart. It is also within easy reach of the Swabian Alb hills. Plochingen has a population of about 14,200 and has good links by rail and road to Baden-Württemberg's state capital Stuttgart. The Manfred-Rommel-Airport and the "Fildermesse" exhibition centre in Stuttgart are easily accessible by motorway. Plochingen lies within the Stuttgart commuter belt and is also on a mainline railway intersection. In 1968 the River Neckar navigation was extended to Plochingen and its Neckar harbour. being the final point of navigation, became a hugely successful commercial hub.





Plochingen has a thriving cultural landscape and there are many small shops offering a relaxed shopping experience. From a rustic Swabian wine tavern to fine dining, there is a wide range of cafés and restaurants serving local and international food and catering for every taste.

Welcome to Plochingen, enjoy your stay!



# Places of interest in Plochingen

You are invited to discover Plochingen on a short walking tour that takes you to the most interesting places. The suggested route marked on the map takes about one hour.

Plochingen's most prominent landmark is St.

## 1. Kirchberg (Church Hill)

Blasius' Church, a late Gothic fortified church dating from 1488. The most interesting details inside are a Romanesque font already used in an earlier church, a significant pulpit stem dating from 1520 and a gallery with a painted balustrade. The stained glass windows were created by the artist Hans Gottfried von Stockhausen in 1999. The neighbouring rectory with Renaissance portals (1611), the adjoining ancient barn and another former rectory called "lägerhaus" are all listed buildings dating back to the 16th century.

### 2. Schulstraße (School Street)

At the top end of the pedestrian precinct, in Schulstraße, there is Gablenberg House, a typical example of a winegrower's dwelling dating from 1799. The large building opposite is the Town Hall which was built in 1900 and contains local government offices. The small square in front of it is livened up by a group of bronze figures by

the artist Andreas Theurer installed in 1988. A few steps further on, in Wiesbrunnenstraße, you can spot an old well-preserved vineyard tower, dating back to the heyday of wine growing in Plochingen. It was used as a watch tower for the armed guard who protected the vineyards in



## 3. Marktplatz (Market Place)





# 4. Marktstraße (Market Street) and


# 5. Fischbrunnenplatz (Fish Fountain Place)

In Marktstraße vou will find some more beautiful medieval half-timbered houses. The building with the distinctive stepped gable is a replica of the ancient "Zehntscheuer" (tithe barn). Next to it, there is a plinth with a female statue by a Plochingen based artist. Wolfgang Thiel. In total, there are eight of these artistic signposts in Plochingen, linking art with signposting. In Fischbrunnenplatz (Fish Fountain Place) there is the "Fischbrunnen" (Fish Fountain) by Franz Otto Lipp, created in 1982. The female bronze figure symbolizes a peasant woman taking water with a bucket. In a small niche in the wall of the "Volksbank" building, facing the Urbanstraße, you can spot a bronze statue depicting St Urban, the winegrowers' patron saint - widely venerated in the olden days as Plochingen was a winegrowers' village. The figure was made by Franz Otto Lipp in 1982. The beautiful halftimbered house opposite called "Köblinhaus" dates back to 1488 and is one of the oldest existing residential and commercial buildings in town. In the "Kreissparkasse" there is a permanent exhibition of woodcuts created by HAP Grieshaber, most notably the huge 12 metres wide depiction



# 6. Hundertwasser-Wohnhaus (Hundertwasser Building)

The distinctive residential and commercial building at the lower end of the pedestrian precinct was built between 1992 and 1994. The facade of the inner courtyard was created by the renowned Viennese artist Friedensreich Hundertwasser. The iconic "Regenturm" (Rain Tower) dominating the building is 33 metres tall and crowned with four gold-plated spheres. Colourful ceramic lines symbolize rainwater running down the walls, ceramic columns in bright colours support the balconies, trees grow



- Kirchberg (Church Hill)
- 2. Schulstraße (School Street)
- 3. Marktplatz (Market Place)
- 4. Marktstraße (Market Street)
- Fischbrunnenplatz (Fish Fountain Place)
- Hundertwasser-Wohnhaus (Hundertwasser Building)



- 7. St. Konrad (St Konrad's Church)
- 8. Bahnhof (Railway Station)
- Kulturpark "Dettinger" (Dettinger Cultural Park)
- Landschaftspark "Bruckenwasen" (Bruckenwasen Landscaped Park)
- 11. Aussichtsturm (lookout tower)



### Places of interest off the main route

# 7. St. Konrad (St Konrad´s Church)

The Roman Catholic St Konrad's Church was built in 1929 by the architect Alfred Schmitt from Stuttgart. Renovated in 1999, the brick building features a distinctive vaulted ceiling with slim wooden arches. It is a particularly impressive example of the architecture of the 1920s.




## 8. Bahnhof (Railway Station)

Plochingen railway station was designed by the renowned architect Theodor Fischer between 1905 and 1907 in Art Nouveau style. He also

created the building next to it which has provided housing for railway employees. It features beautiful portals with Art Nouveau reliefs.

# Kulturpark "Dettinger" (Dettinger Cultural Park)

In 1992 the premises of the former mill stone factory, Dettinger, were converted into a cultural park. The workshops dating from the late 19th century still house some of the old industrial facilities and machines thus preserving for future generations the working environment of that time. As a culturally important site, the park, including the former workshops, a landscaped garden and an Art Nouveau villa, is a conservation area. In some of the buildings artists' workshops and studios have been set up, others provide space for cultural events. The landscaped garden with its old trees, the lovely children's playground and the boule lane is the park's centrepiece and a popular



# 10. Landschaftspark "Bruckenwasen" (Bruckenwasen Landscaped Park)



# 11. Aussichtsturm (lookout tower)

Overlooking Plochingen and the Neckar Valley, this iconic tower was built in 1938 to mark the 50th anniversary of the "Schwäbische Albverein" (Swabian Alb ramblers´ society). The sandstone cladding is local Angulaten sandstone and came from a quarry in Plochingen which is now closed. The tower is located in the Stumpenhof district of



#### Contact

For more information please contact us.

# PlochingenInfo

Marktstraße 36 | 73207 Plochingen | Germany phone: +49 (o) 7153 / 7005-250 email: tourismus@plochingen.de

www.plochingen.de







#### PlochingenInfo

Marktstraße 36 | 73207 Plochingen | Germany Tel. 07153 / 7005-250 | tourismus@plochingen.de www.plochingen.de

Conception, text, design: Kulturamt Plochingen This brochure consists of 70% PEFC-certified paper.

June 2024 | cover photo: ©Pressel-Fotodesign

Follow us on Facebook and/or Instagram: Plochingen Tourismus